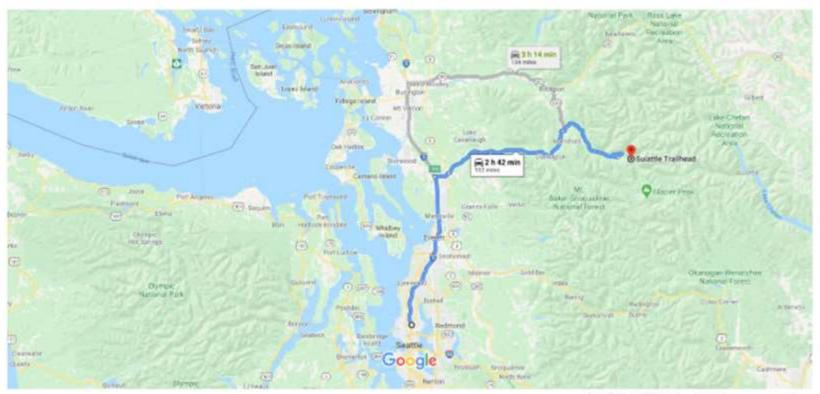


Google Maps Green Lake Park & Ride to Suiattle Trailhead

Drive 102 miles, 2 h 42 min

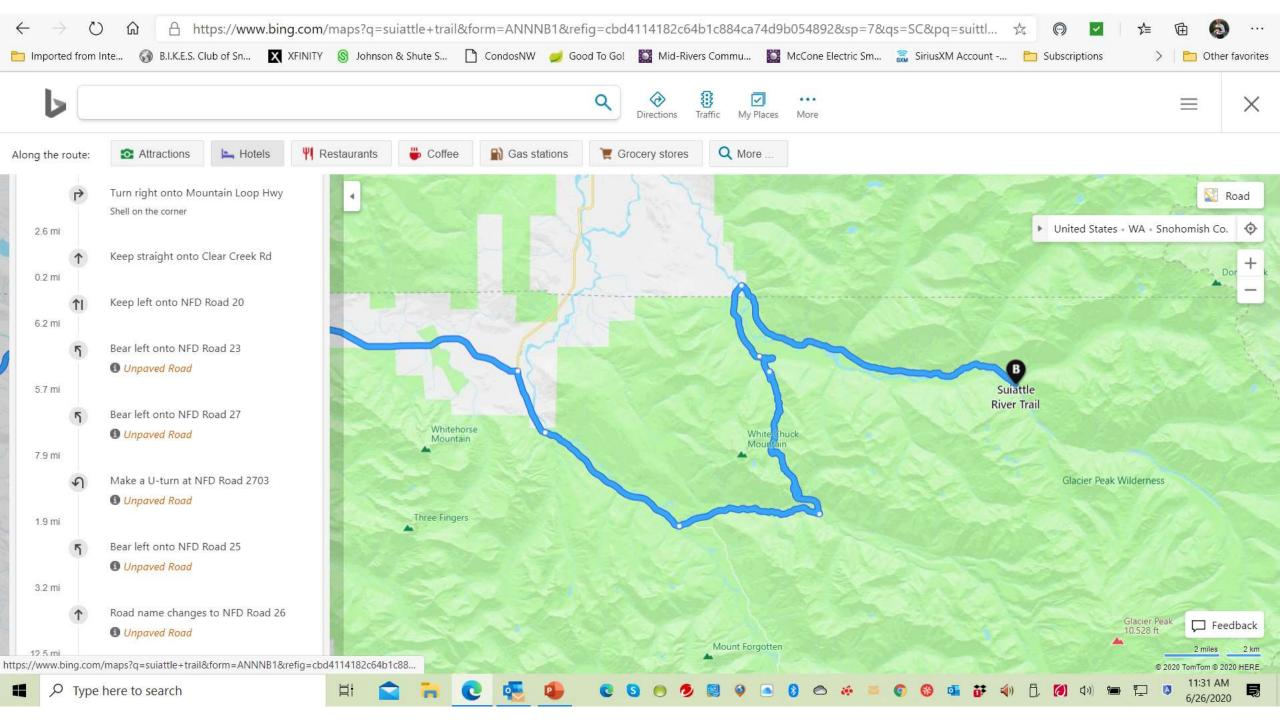


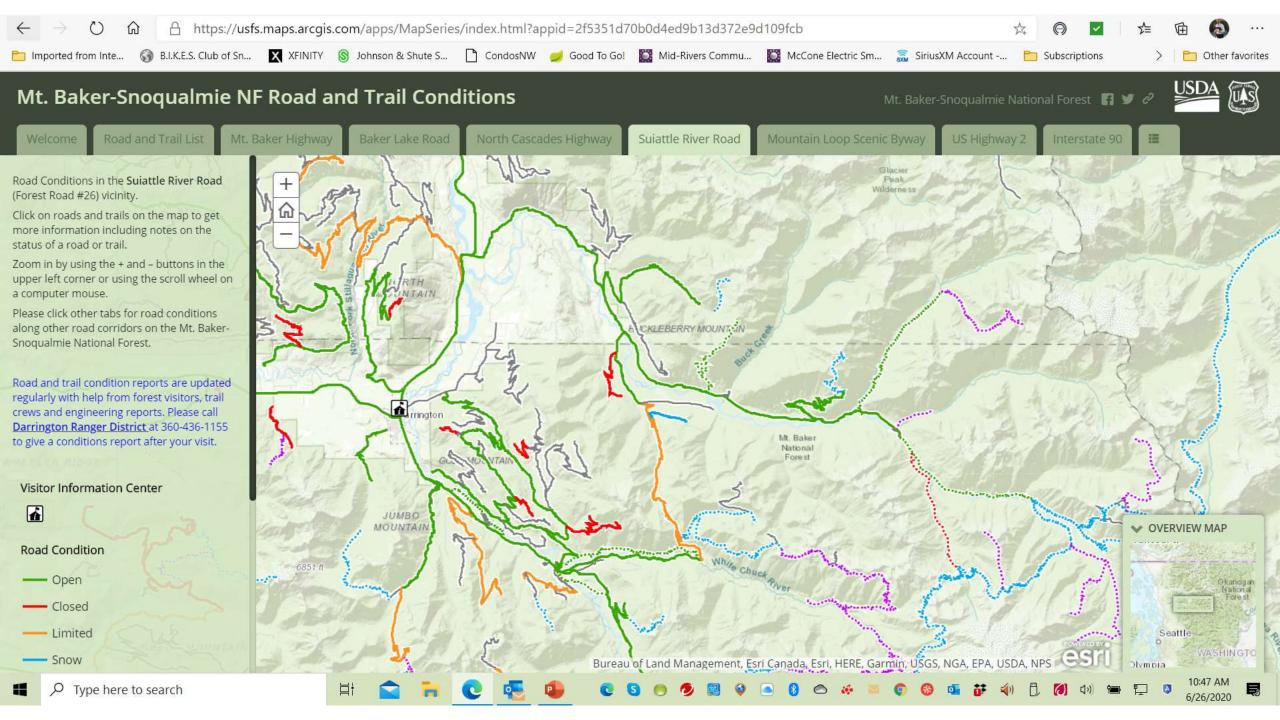
Map data 02020 Google 10 mi L

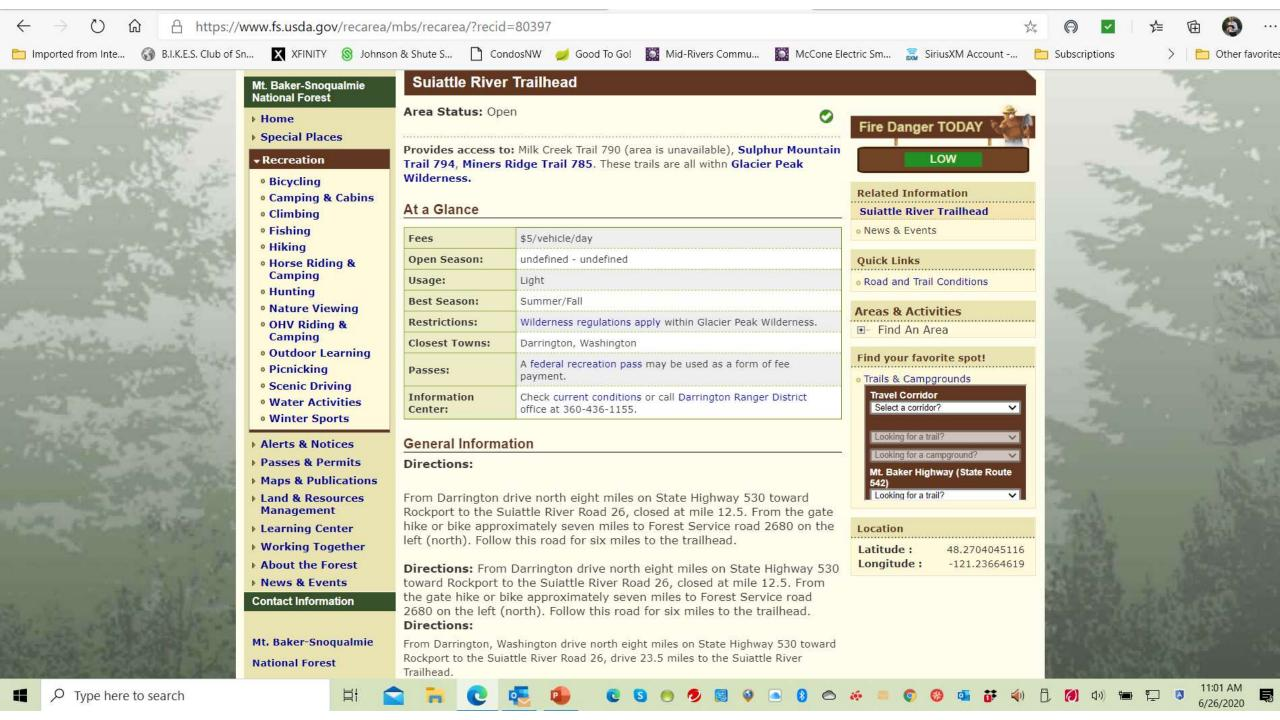
via I-5 N and WA-530 E/State Rte 2 h 42 min 530 NE 102 miles

via I-5 N

3 h 14 min



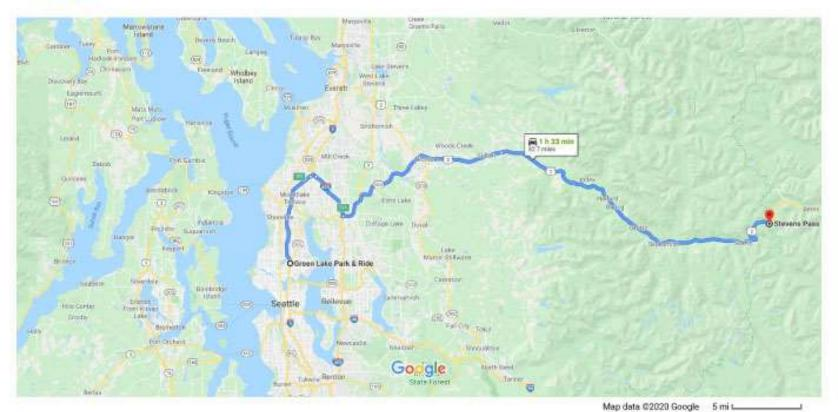






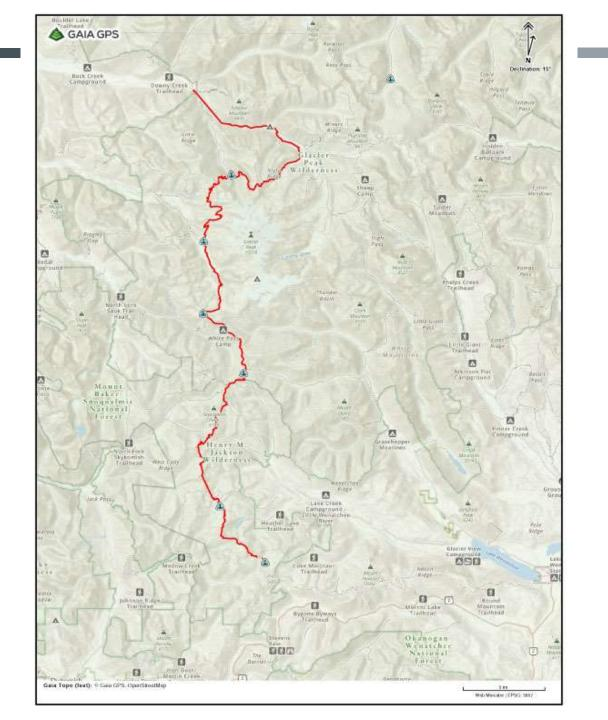
Google Maps Green Lake Park & Ride to Stevens Pass, U.S. 2, Skykomish, WA

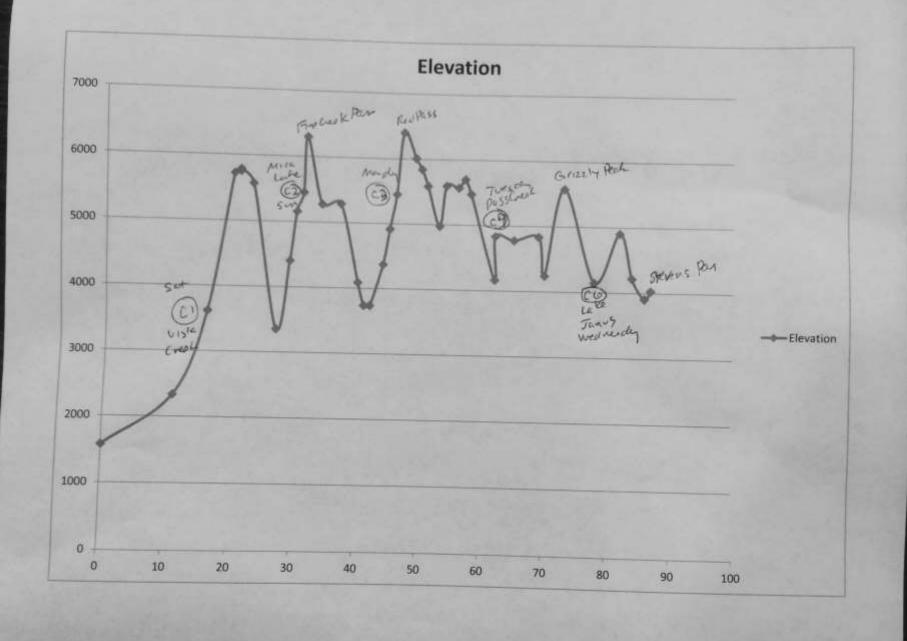
Drive 82.7 miles, 1 h 33 min

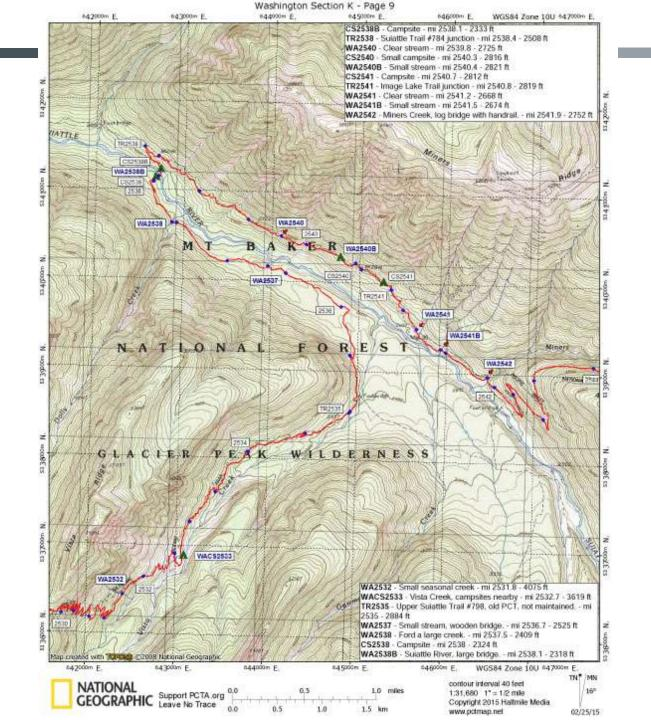


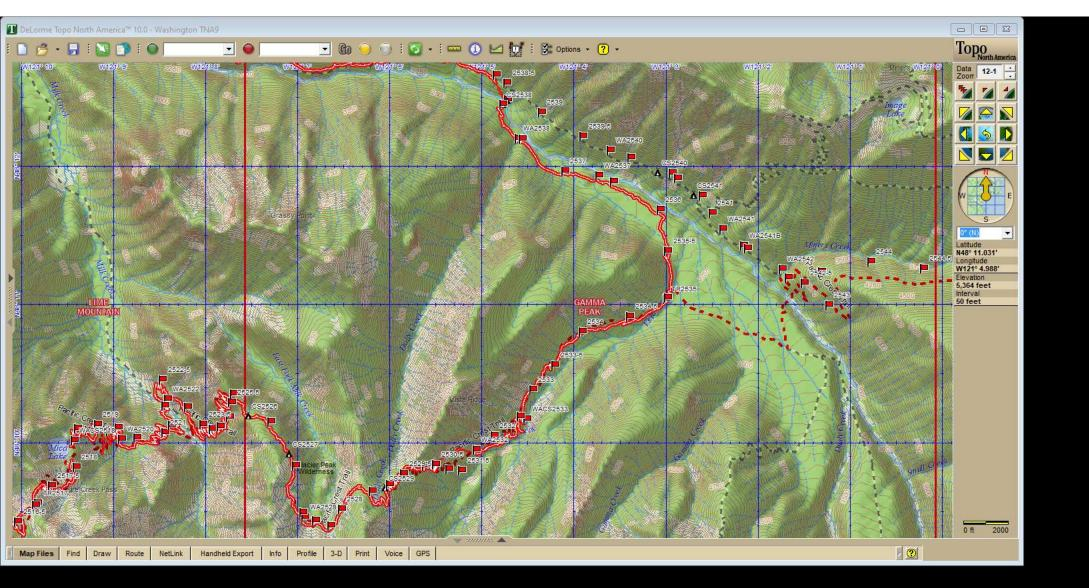
via US-2 1 h 33 min Fastest route, the usual traffic 82.7 miles

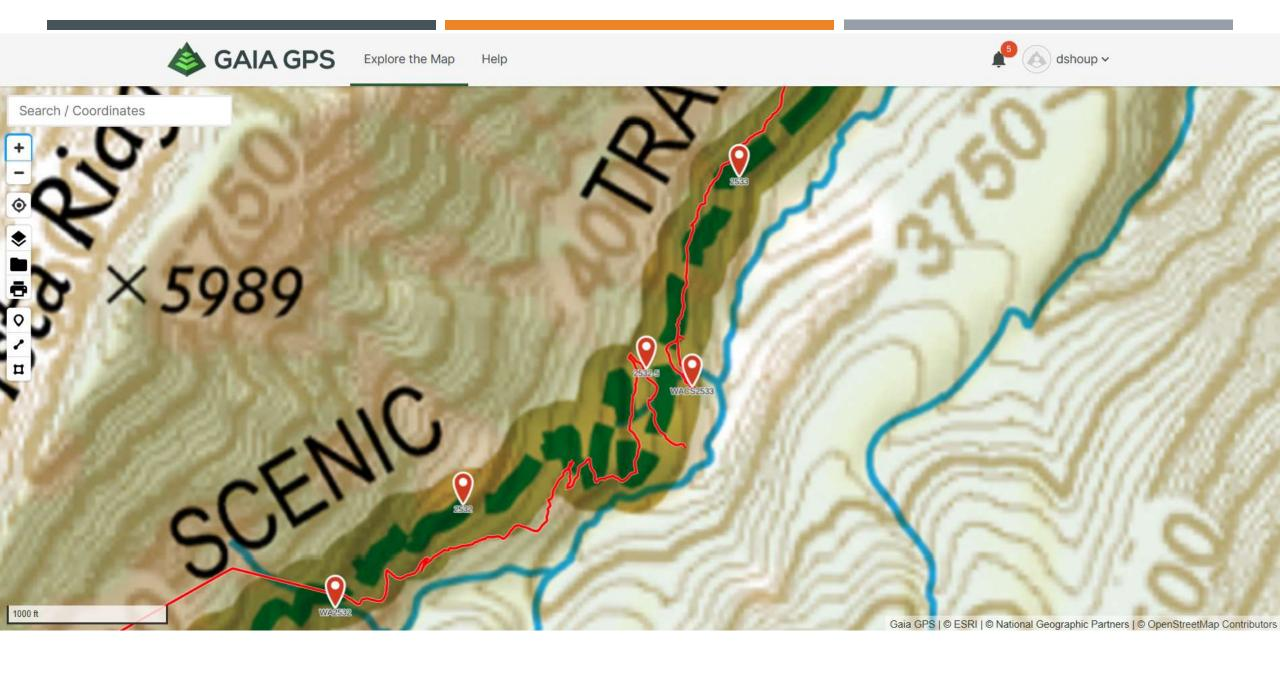
Explore Stevens Pass





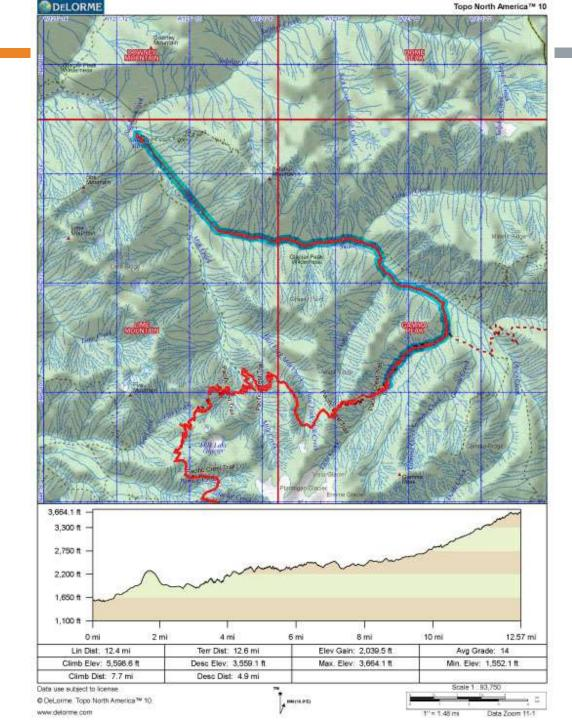






DAY 1 SUIATTLE RIVER TO VISTA CREEK

9/12/2015





















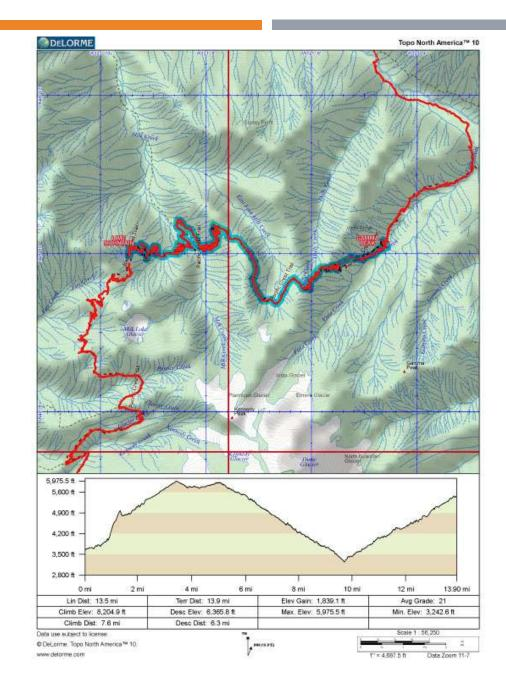


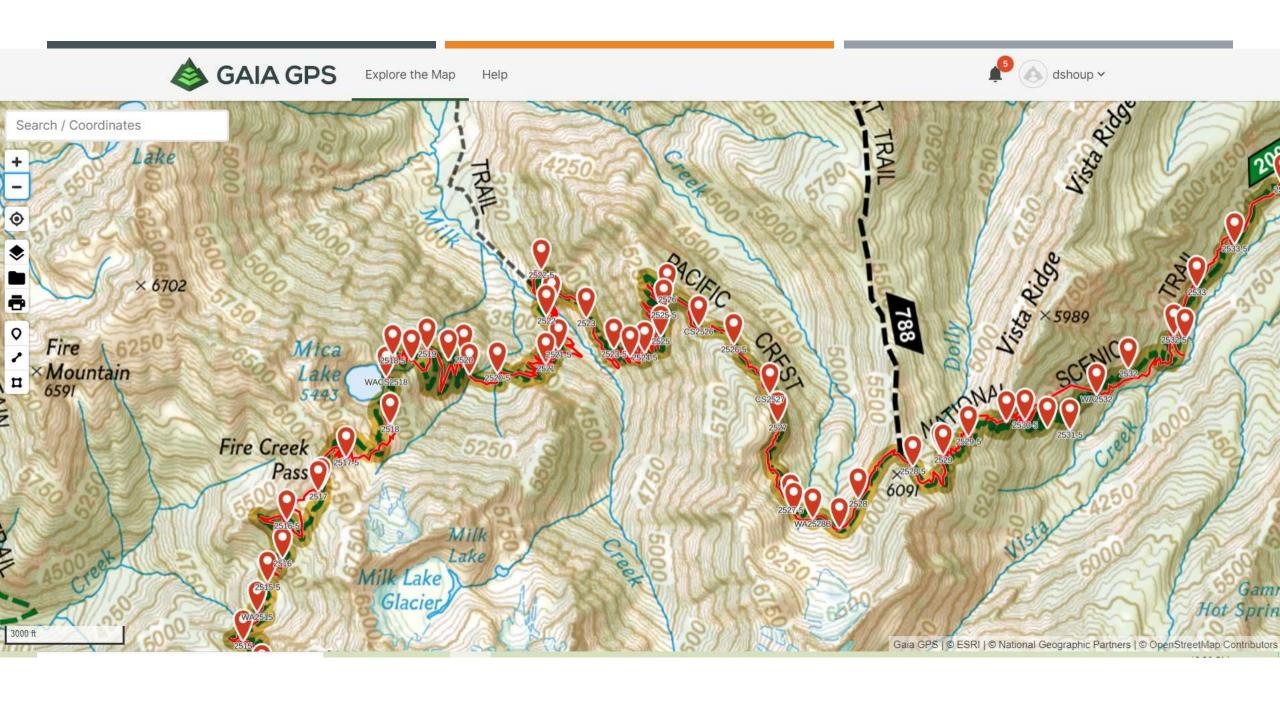





DAY 2 VISTA CREEK TO MICA LAKE

9/13/2015



































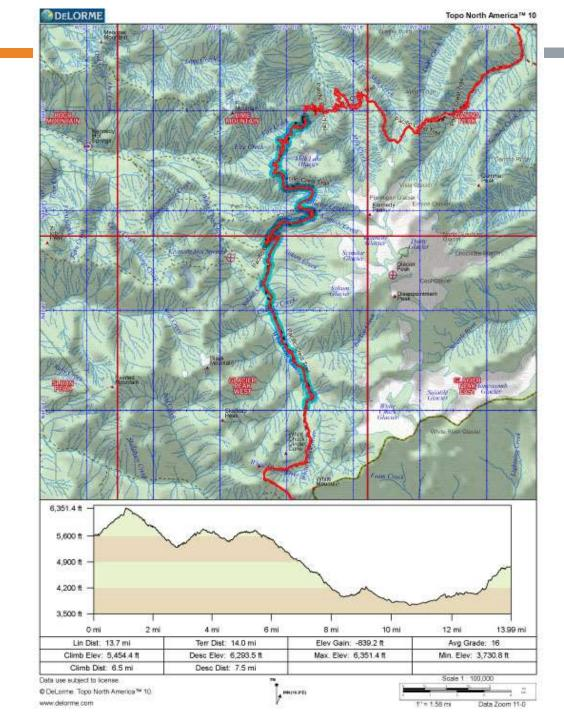






DAY 3 MICA LAKE TO TRAILSIDE CREEK

9/14/2015







































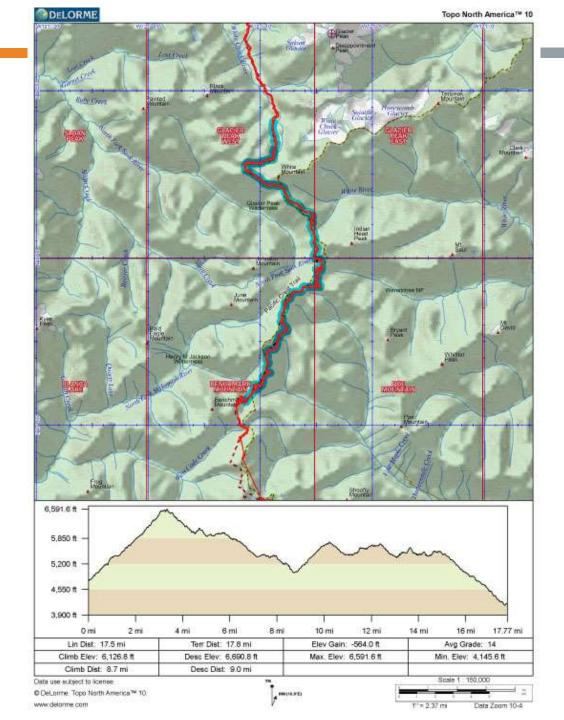


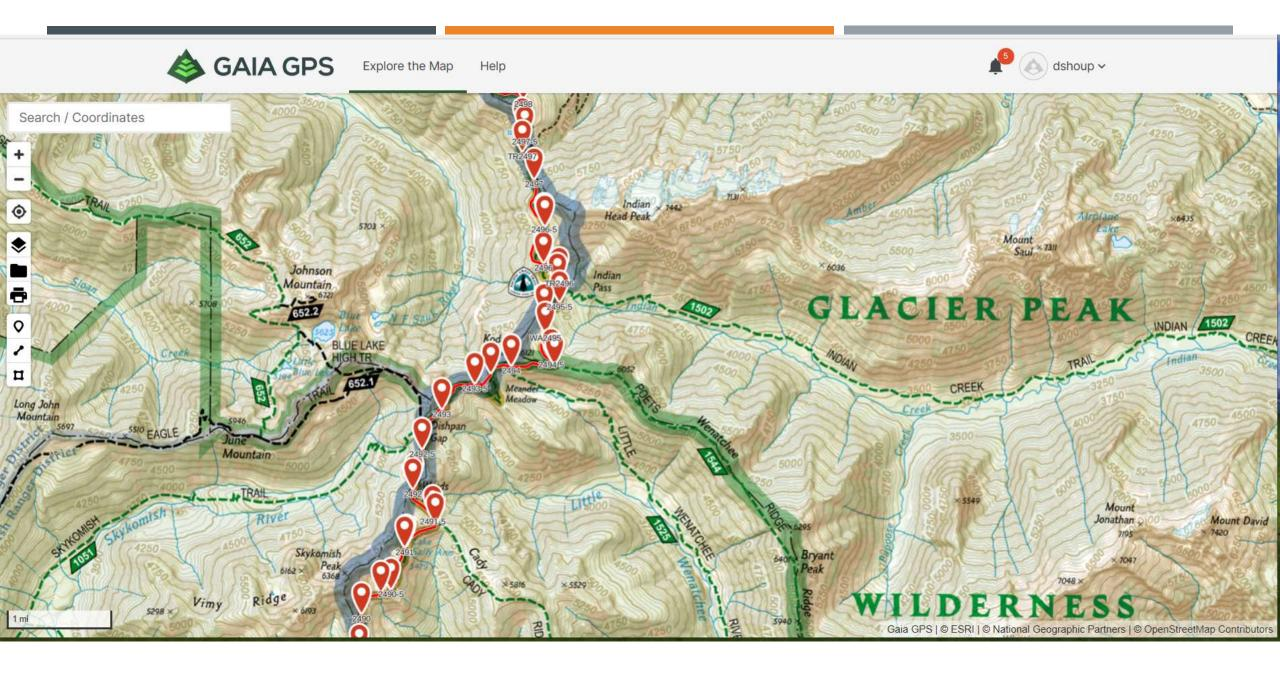




DAY 4 TRAILSIDE CREEK TO PASS CREEK

9/15/2015





























































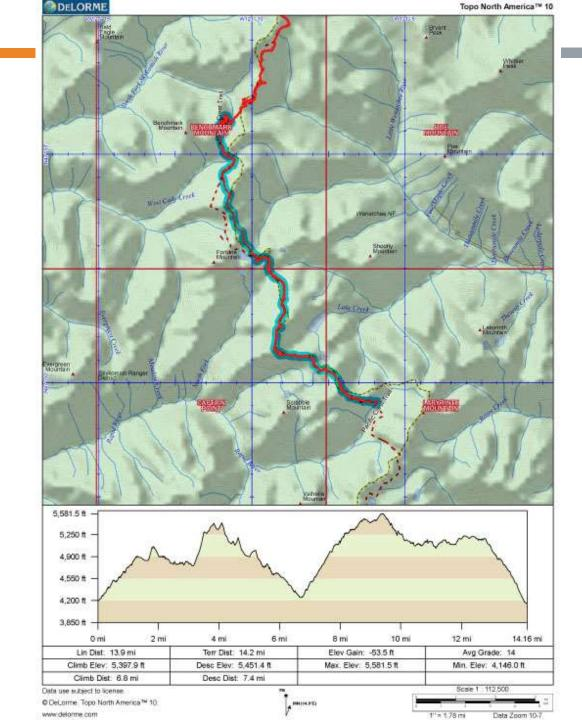


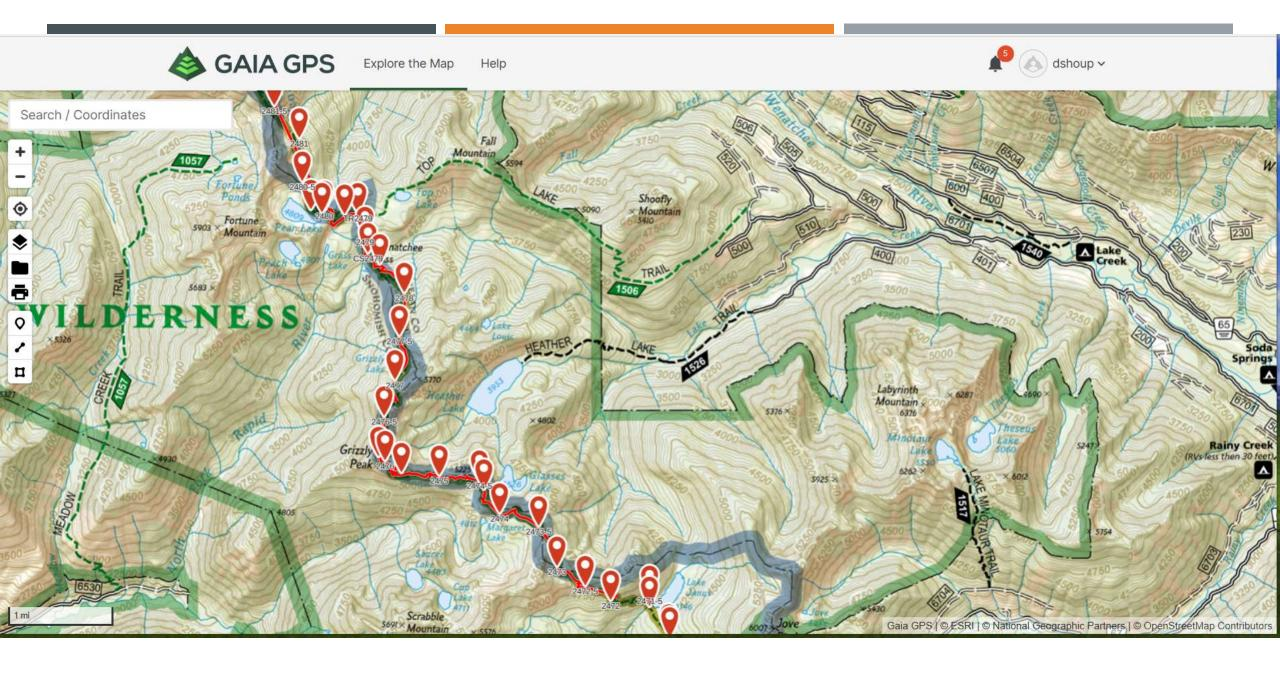




DAY 5 PASS CREEK TO LAKE JANUS

9/16/2015














































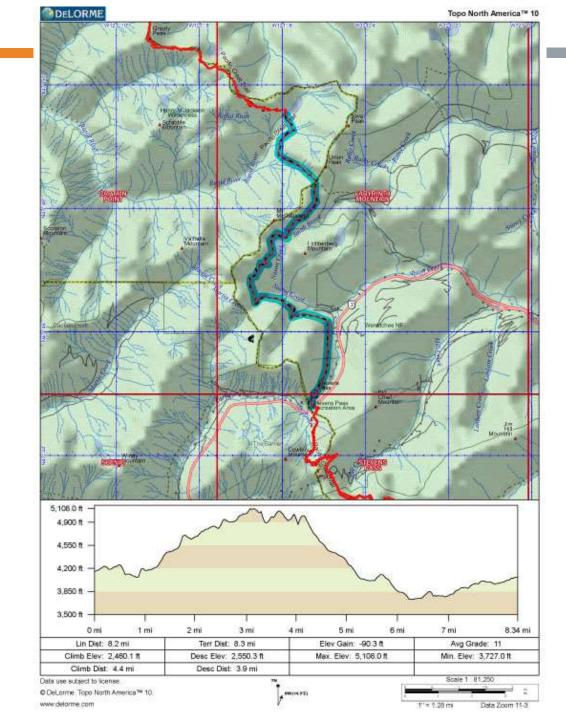


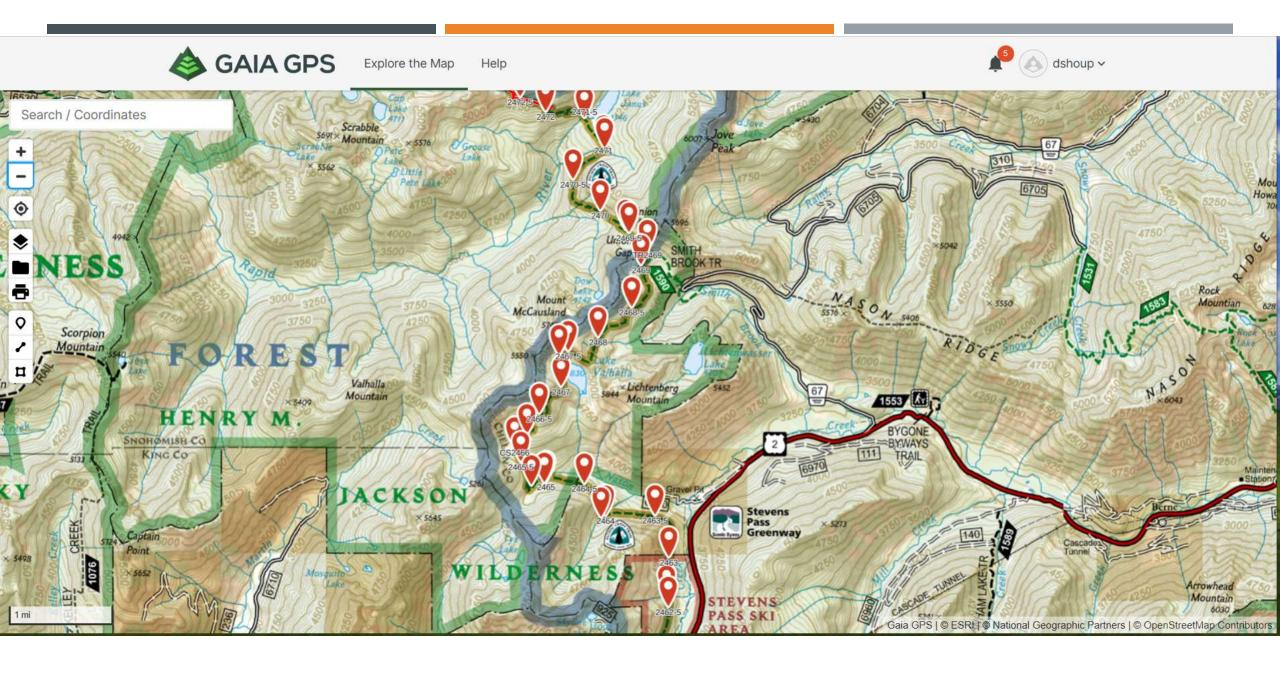





DAY 6 LAKE JANUS TO STEVENS PASS

9/17/2015






















Prepared		9/11/2015					
Description	PCT Mileage per Half Mile	Elevation	Cumulative Miles		Campsite number - Option C	Day of the Week	Miles since last campsite - option C
Drive from Seattle to end of							
Sulattle River Road Lots of water along Sulattle		1572					
River Trail, per 9/2/2015 WTA report							
Campsite	2538						
Water - Dolly Creek	2538						
Vista Creek Camp - water	2533					1 Saturday	16
Milk Creek camp - no water							
Vista Ridge top	2528	5600	21				
East Fork Milk Creek - Water	2528	5758	21	6	K.		
Creek	2528	5785	21				
Campsite (dry camp; get water at 2528)	2526	5575	23	di.			
Cross Milk Creek on bridge - water	2522	3355	27	2	ê		
- water Large Creek - water	2520						
Large stream, campsite							
nearby - water	2519	5161	30				
Mica Lake - campsites- water	2518	5455	31	3		2 Sunday	15
Fire Creek Pass	2517.5	6300	31.5				
Cross Fire Creek - water	2515	5279	34	3	É		
Campaites, shortly after cross Glacier Creek - water	2512	5294	37	3	Š		
Several campsites, short distance after fording a large stream, near Sitkum Creek	2509						
Stream, small wooden bridge - water	2508		41				
onage - water Water	2507						
	2507		44				
Ford large stream Large creek, wooden bridge, campaites nearby -							
water	2504						
Campsite and water	2503				3	3 Monday	15
Red Pass	2502						
Small seasonal stream	2500		49				
White Pass	2499	5843	50	65			
Reflection Pond - campsite.only sludgy water per 8/8/15 report	2498	5588	51				
Indian Pass, campsite (no water)	2496	4976	53	É			
Side trail to Kodak Peak	2495						
Dishpan Gap	2493						
Wards Pass, campsite (no							
water) Lake Sally Ann, campsite,	2492		57				
toliet - water	2491				l.		
Cady Pass Base Crook compete tolics	2487	4165	62				
Pass Creek,campsite, toliet - water	2487	4836	62	. 7		4 Tuesday	16
Large campaite, seasonal stream	2484	4777	65	ii.			
Pear Lake campsite; water, next water Lake Janus	2480	4836	69	9			
Wenatchee Pass	2479	4245	70				

Grizzty Peak	2476	5582	73				
Lake Janus campsite and loilet, water	2471	4148	78	6	5	Wednesday	S16
Lake Valhalla campsite, iol's of water sources here to Stevens Pass	2467	4906	82				
Nason Creek, water	2465	4219	84	2			
Creek, water	2463	3909	86				
Stevens Pass	2462	4031	87			Thursday	
olicyclia Pass	2402	4031	67			Titursuay	8

PROS AND CONS

- PROS
- Relatively easy access
- Well maintained PCT trail
- Multiple campsite options
- Awesome scenery
- Opportunity to meet thru-hikers

- CONS
- Rough road that is occasionally closed
- Trees across trail especially Suiattle Trail
- Campsites can be full
- Very remote

QUESTIONS